


# **Table of Contents**

## Page 3 Introduction 4 Reality Data Challenges Faced by Road Engineers 5 Make Your Real World Easier with iTwin® Capture Cloud Services 6 **iTwin Capture Cloud Services** Advance Your Infrastructure Workflows with Reality **Modeling Service** Advance Your Infrastructure Workflows with Reality 8 **Management Service** Advance Your Infrastructure Workflows with Reality 9 **Analysis Service** 10 Generate Real-world ROI with AI 11 Al in Reality Data Workflows 12 Use Case: Benesch 13 **Getting Started**




# Introduction

Road engineers are dealing with real-world data in their daily tasks to aid asset inspection and inventory management.

Nevertheless, they encounter challenges handling extensive datasets, large file sizes, and diverse formats from various capture systems.

Additionally, they are struggling to promptly update digital twins, which is crucial for asset safety and widespread accessibility of reality data.

Discover how to unlock data from silos and leverage the power of artificial intelligence to pave the way for safe and sustainable transportation infrastructure.



# Reality Data Challenges Faced by Road Engineers

As reality capture experts, we understand you, and we know that you're daily dealing with many challenges, including:

#### **Large Data Volume**

Terabytes or petabytes of reality data captured over time are living on disk space or cloud storage, often not delivering their entire value.

#### **Manual Work**

Updating digital twins at the speed of data collection requires countless hours of manual and tedious extraction work.

#### **Various Captures**

There is a multiplicity of captured reality data (type, time, and system) and a struggle for how to combine it all together and extract the most intelligence.

#### **Cold Data**

Beyond data capture and feature extraction, granting easy access to relevant information to all stakeholders is also a real concern. Data is usually on hard disks for privileged use.

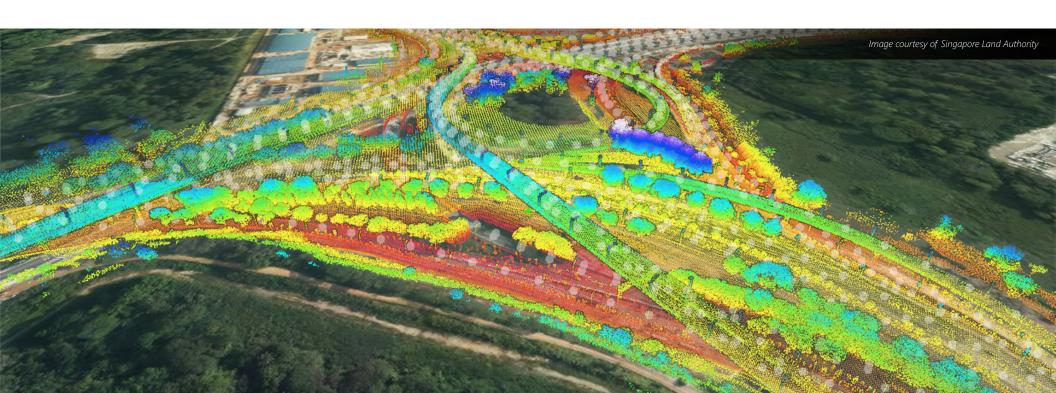
2 B

# Make Your Real World Easier with iTwin Capture Cloud Services

With iTwin Capture Cloud Services, you can continuously update your digital twin with valuable information extracted from reality data—such as photos, point clouds, and reality meshes—leveraging automated analysis capabilities.

iTwin Capture Cloud Services democratizes reality capture and enables any infrastructure practitioner to access reality capture capabilities to model, manage, analyze, and share reality data to add reality data and real-world insights to digital twins.

This common reality data environment serves as a single source of truth to advance infrastructure workflows, using a data-centric approach for multiple users and applications.



# iTwin Capture Cloud Services

iTwin Capture Cloud relies on three main services:



**Reality Modeling** 

Turns images or point clouds into meshes.



### **Reality Management**

Hosts and manages access rights to reality data, including importing and converting.



### **Reality Analysis**

Executes automatic feature extraction from reality data.




Learn more about iTwin Capture Cloud Services >

# Advance Your Infrastructure Workflows with Reality Modeling Service

## Capture, create, and enhance reality data

- iTwin Capture enables you to create and enhance engineering-ready reality data—such as reality meshes, classified point clouds, anonymized images, and orthophotos of any size and resolution—using any digital camera, scanner, or mobile mapping device.
- Leverage on-premise or cloud processing capabilities to scale your production and fit your business needs.



# Advance Your Infrastructure Workflows with Reality Management Service

## Manage, catalog, and share reality data

- Federate all your reality data into a common reality data environment. Use an unlimited number of reality data of any size and type, such as ground or aerial-captured point clouds or photos.
- Organize, catalog, and index your reality data to enable effective search and accelerate your workflow.
- Easily and securely make data accessible to any authorized stakeholder on any device.



# Advance Your Infrastructure Workflows with Reality Analysis Service

## Validate, extract insights, and deliver

- Easily make data actionable so that any stakeholders get the right information at the right time to make more informed and timely decisions.
- Visually assess the quality of your reality data that is optimized for streaming and web publishing, control alignment, and dimensions with dedicated capabilities before handing it over to engineering and operations teams.
- Leverage automatic feature extraction and machine learning to turn reality data into field truth insights for data-driven decisions.
- Get the most of your reality data to serve as a key component of your digital twins using the iTwin Platform or any third-party software.



# Generate Real-world ROI with AI

Artificial intelligence accelerates feature extraction from reality data. By replacing long and tedious manual operations, it helps save time and improve productivity. It also helps increase safety and reduce expensive on-site visits.

Artificial intelligence is mainly used in the transportation industry for inspection and asset inventory.

### **Defect Inspection**

Identifying early critical flaws in infrastructures (road, bridge, or rail) is key to ensuring their sustainability. To enable more frequent inspections, leverage Al-driven detection of:

- Cracks
- Corrosion
- Spalling

### **Asset Inventory**

When performing large-scale design or maintenance operations on transportation infrastructure, it is important to have an accurate and up-to-date knowledge of the existing environment. Leveraging advanced AI-technology, reality analysis service automates your answers to these questions:

- Where are my assets? (signals, poles, maintenance holes, etc.)
- How many assets do I have?
- What is the status of my assets?



# **Al in Reality Data Workflows**

## iTwin journey

01

Capture and manage reality data.

Any type, any size.

- Images
- Point clouds
- Meshes
- Orthophotos
- Video

03

Actionable insights available to all stakeholders in an updated view of infrastructure's condition.

02

Al-analysis:

 Automatic feature detection driven by custom machine learning models.

04

- Time saved
- Productivity gains
- New workflows enabled
- Safety increased



# **Bentley**<sup>®</sup>



### **Benesch**

AI/ML-driven Pavement Crack Detection | United States

Most public agency assets include pavement and, therefore, require crack detection survey and maintenance. Given that traditional pavement assessment practices and technology are time-consuming and inaccurate, Benesch explored integrating artificial intelligence and machine learning (ML) into their field data collection workflows, targeting crack detection in pavement. However, they faced challenges closing the gap between digitally identifying cracks and classifying the cracks based on condition assessment. Therefore, they sought to develop their pavement crack detection technology solution.

They selected Bentley's iTwin Capture Modeler, AssetWise®, and iTwin to pilot their digital innovation at three active project sites in the United States, creating digital twins of the sites. Bentley technology harnessed the power of Al and ML, streamlining the crack detection process and feeding the data into a digital twin for analysis. The solution automates digitization of the crack linework data and saves 75% in field time, and is expected to save USD 144,000 in 100 airport inspections without impacting traffic and/or airport operations.

Project Playbook: AssetWise, iTwin, iTwin Capture, MicroStation®

Read the full case study

# **Getting Started**

Ready to unlock data from silos and leverage added value from artificial intelligence?

**iTwin Capture Cloud Services** 

Learn more

© 2024 Bentley Systems, Incorporated. Bentley, the Bentley logo, AssetWise, iTwin, iTwin Capture, iTwin Capture Cloud Services, iTwin Capture Modeler, and MicroStation are either registered or unregistered trademarks or service marks of Bentley Systems, Incorporated or one of its direct or indirect wholly owned subsidiaries. Other brands and product names are trademarks of their respective owners. 793401-24

